Sims Road Dryland Farm Walla Walla County 8 Miles North of Touchet, WA

Asking Price: \$1,200,000

Total Assessor Acres: 1,290.26 acres

FSA Farmland: 1,277.21 acres

FSA Cropland: 1,174.92 acres

CRP Acres: 496.08 acres (10/1/21 to 9/30/31) @ \$66.79/Acre

276.30 acres Existing CRP to be Enhanced

219.78 acres New CRP to be Planted

Current Farm Lease: Written lease from 10/1/20 to 10/1/30.

First two years 20% crop share to owners thereafter 30%.

Tenant pays most all expenses. Lease on Cropland only not CRP.

122.50 acres planted to Winter Wheat

Property Taxes: \$3,595 +- (2021)

Soil Information: See attached Soils map

Improvements: Two Grain Bins and Leg (Electricity is disconnected)

Seller will pay the penalty to remove the land from the CRP if buyer does not want the CRP. House, Barn and 1.5 acres has been sold and is not included in the sale.



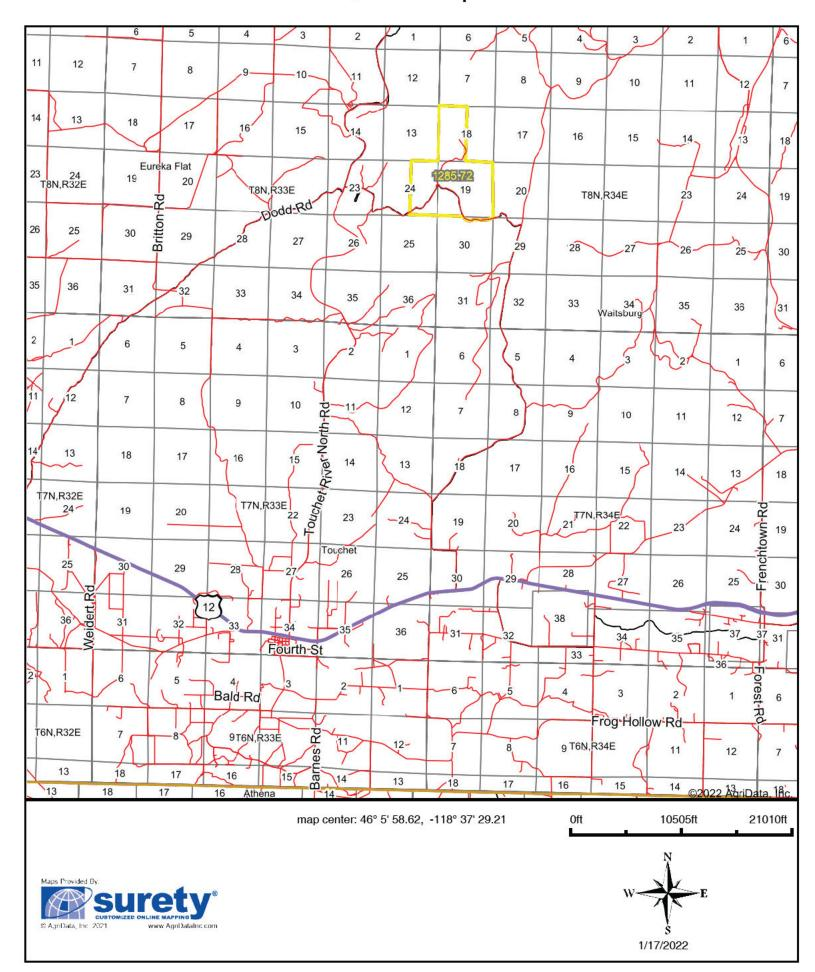
320 N. Colville Street-Walla Walla, WA 99362 Office: 509-524-9055

Mark Grant Accredited Land Consultant Broker/Owner mark.grant@heritagelandgroup.com
Cell: 509-520-1906

Michael Grant Broker michael@heritagelandgroup.com Cell: 509-520-0895

This information is deemed reliable, but not guaranteed. Under no circumstances should the information contained herein be relied upon by any person in making a decision to purchase any of the described properties. Be advised prospective purchasers to verify all information in regard to the property by their own independent investigation and, in particular, to verify, if important to them, room sizes, the square footage, lot size, property boundaries, age of structures, school, district, flood insurance, zoning, restrictions and easements, fixtures or personal property excluded, and availability of water and sewer prior to submitting an offer to purchase the property.

Overview Map



FARM: 4749

Washington U.S. Department of Agriculture Prepared: 1/10/22 11:35 AM

Walla Walla Farm Service Agency Crop Year: 2022

Report ID: FSA-156EZ Abbreviated 156 Farm Record Page: 1 of 2

DISCLAIMER: This is data extracted from the web farm database. Because of potential messaging failures in MIDAS, this data is not guaranteed to be an accurate and complete representation of data contained in the MIDAS system, which is the system of record for Farm Records.

and complete representation of data contained in the middle system, which is the system of record for a limit records.

Operator Name Farm Identifier Recon Number

2019 - 17

Farms Associated with Operator:

3785, 4440

ARC/PLC G/I/F Eligibility: Eligible

CRP Contract Number(s): 11361A, 11361

Farmland	Cropland	DCP Cropland	WBP	WRP	EWP	CRP Cropland	GRP	Farm Status	Number of Tracts
1277.21	1174.92	1174.92	0.0	0.0	0.0	496.08	0.0	Active	1
State Conservation	Other Conservation	Effective DCP Cropland	Double Cropped	MPL/FV	VP				
0.0	0.0	678.84	0.0	0.0					
				ARC/I	PLC				
PLC	PLC ARC-CO		ARC-	IC	PLC-De	fault	ARC-CO-Defau	ılt	ARC-IC-Default
WHEAT, E	BARLY	NONE	NON	E	NON	IE	NONE		NONE
Crop	Base Acreage			PLC Yield C	CCC-505 CRP Reduction	on			
WHEAT	560	0.66		62	22.84				
BARLEY	118	3.18		46	4.82				
Total Base Acre	es: 678	3.84							

Tract Number: 527 Description J15H,K14,K15L (18,19-8-34,24-8-33)*GIS

FSA Physical Location : Walla Walla, WA ANSI Physical Location: Walla Walla, WA

BIA Range Unit Number:

HEL Status: HEL: conservation system is being actively applied

Wetland Status: Wetland determinations not complete

WL Violations: None

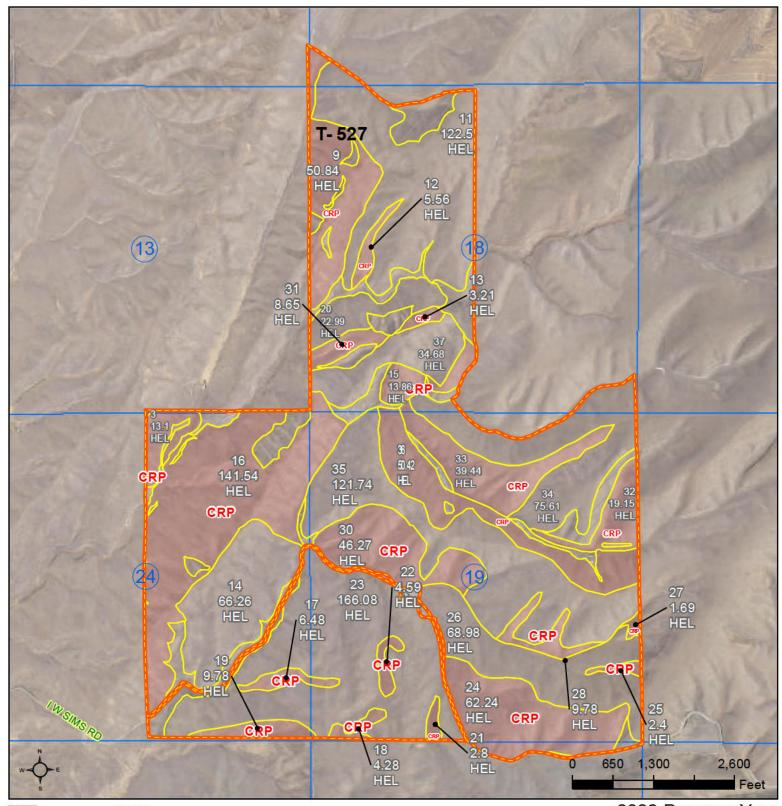
Farmland	Cropland	DCP Cropland	WBP	WR	lP	EWP	CRP Cropland	GRP
1277.21	1174.92	1174.92	0.0	0.0	0	0.0	496.08	0.0
State Conservation	Other Conservation	Effective DCP Cropland	l	Double Cropped	MPL	/FWP		
0.0	0.0	678.84		0.0	0	0.0		
Crop	Base Acreac		PLC Yield	CCC-505				

Crop	Base Acreage	PLC Yield	CCC-505 CRP Reduction
WHEAT	560.66	62	22.84
BARLEY	118.18	46	4.82
Total Base Acres	678 84		

Owners:



Walla Walla County, Washington





Other Ag CRP 2022 Program Year
Map Created December 06, 2021

Map Created December 06, 2021

Wetland Determination Identifiers

Restricted Use

Limited Restrictions

Exempt from Conservation Compliance Provisions


Tract Cropland Total: 1174.92 acres

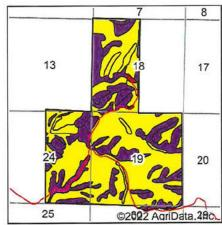
Farm **4749** Tract **527**

WA071_T527

United States Department of Agriculture (USDA) Farm Service Agency (FSA) maps are for FSA Program administration only. This map does not represent a legal survey or reflect actual ownership; rather it depicts the information provided directly from the producer and/or National Agricultural Imagery Program (NAIP) imagery. The producer accepts he data as is and assumes all risks associated with its use. USDA-FSA assumes no responsibility for actual or consequential damage incurred as a result of any user's reliance on this data outside FSA Programs. Wetland identifiers do not represent he size, shape, or specific determination of the area. Refer to your original determination (CPA-026 and attached maps) for exact boundaries and determinations or contact USDA Natural Resources Conservation Service (NRCS).

Soils Map





State: Washington
County: Walla Walla
Location: 19-8N-34E
Township: Waitsburg
Acres: 1286.71
Date: 1/13/2022

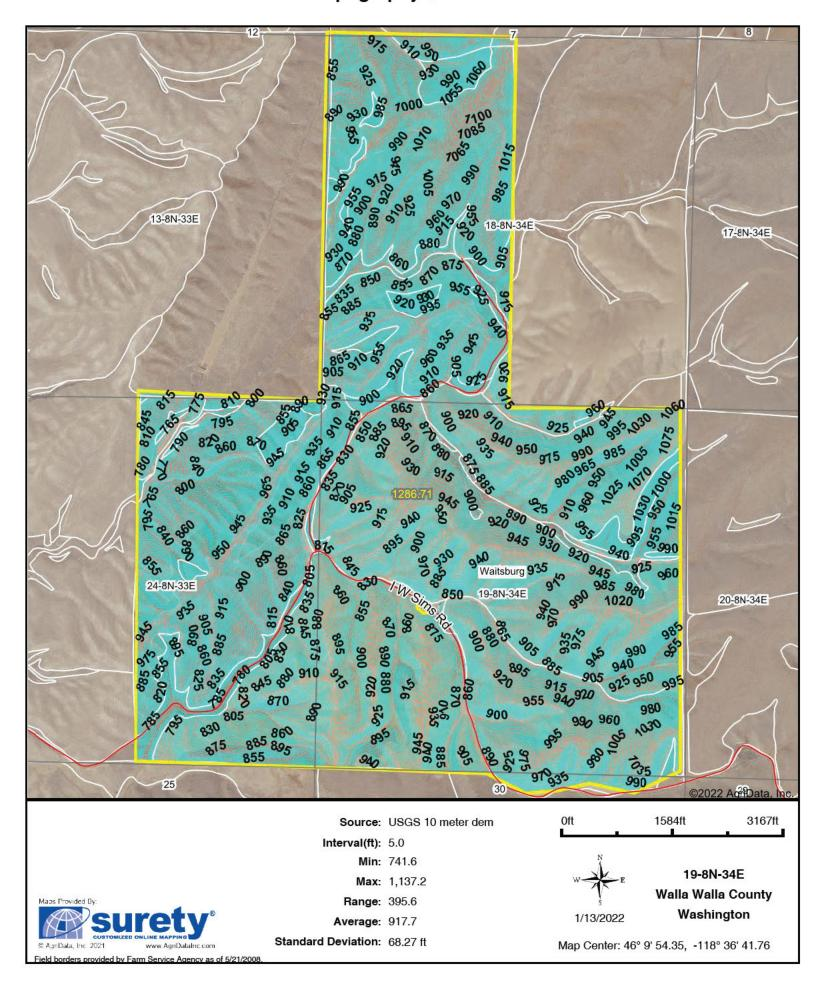




Soils data provided by USDA and NRCS.

Area S	Symbol: WA671, S	Soil Area	Version: 6	i		
Code	Soil Description	Acres	Percent of field	Non-Irr Class Legend	Non- Irr Class *c	Irr Class *c
RID	Ritzville silt loam, 8 to 30 percent slopes	792.23	61.6%		IVe	Vle
EfE	Ellisforde silt loam, 30 to 45 percent slopes	266.76	20.7%		Vle	VIIe
RIE	Ritzville silt loam, 30 to 45 percent slopes	161.10	12.5%		Vle	Vle
EfD	Ellisforde silt loam, 15 to 30 percent slopes	34.67	2.7%		IVe	Vle
RvD2	Ritzville very fine sandy loam, volcanic-ash variant, 8 to 30 percent slopes, eroded	11.31	0.9%		IVe	Vle
VaC	Vitrandic Haploxerepts, 15 to 30 percent slopes	7.94	0.6%		IVe	Vle
BcF	Basalt rockland, steep	4.69	0.4%		VIIIs	
EfE2	Ellisforde silt loam, 30 to 45 percent slopes, eroded	4.35	0.3%		Vle	
RIF	Ritzville silt loam, 45 to 60 percent slopes	3.66	0.3%		VIIe	

Topography Contours



Page 1 of 2

CRP-1 (07-06-20)	U.S. DEPARTMENT OF AGRICULTURE Commodity Credit Corporation		1. ST. & CO. CODE & 53	ADMIN. LOCATION 071	2. SIGN-UP NUMBER 56
CONSER	ATION RESERVE PROGRAM CONTRA	СТ	3. CONTRACT NUMB	ER 361A	4. ACRES FOR ENROLLMENT 496.08
5A. COUNTY FSA	OFFICE ADDRESS (Include Zip Code)		6. TRACT NUMBER	7. CONTRACT PERIOD	
WALLA WALLA COU 325 NORTH 13TH WALLA WALLA, WA	INTY FARM SERVICE AGENCY		527	FROM: (MM-DD-YYYY) 10-01-2021	TO: (MM-DD-YYYY) 09-30-2031
			8. SIGNUP TYPE: General		
5B. COUNTY FSA	OFFICE PHONE NUMBER		General		
(Include Area Co	ode):				

THIS CONTRACT is entered into between the Commodity Credit Corporation (referred to as "CCC") and the undersigned owners, operators, or tenants (referred to as "the Participant".) The Participant agrees to place the designated acreage into the Conservation Reserve Program ("CRP") or other use set by CCC for the stipulated contract period from the date the Contract is executed by the CCC. The Participant also agrees to implement on such designated acreage the Conservation Plan developed for such acreage and approved by the CCC and the Participant. Additionally, the Participant and CCC agree to comply with the terms and conditions contained in this Contract, including the Appendix to this Contract, entitled Appendix to CRP-1, Conservation Reserve Program Contract (referred to as "Appendix"). By signing below, the Participant acknowledges receipt of a copy of the Appendix/Appendices for the applicable contract period. The terms and conditions of this contract are contained in this Form CRP-1 and in the CRP-1 Appendix and any addendum thereto. BY SIGNING THIS CONTRACT PARTICIPANTS ACKNOWLEDGE RECEIPT OF THE FOLLOWING FORMS: CRP-1; CRP-1 Appendix and any addendum thereto; and, CRP-2, CRP-2C, CRP-2G, or CRP-2C30, as applicable.

9A. Rental Rate Per Acre \$ 66.79	10. Identificati	dditional space)			
9B. Annual Contract Payment \$ 33,134.00	A. Tract No.	B. Field No.	C. Practice No.	D. Acres	E. Total Estimated Cost-Share
9C. First Year Payment \$	527	3	CP1	13.10	\$ 983.00
(Item 9C is applicable only when the first year payment is	527	9	CP1	50.84	\$ 3,813.00
prorated.)	527	12	CP1	5.56	\$ 417.00

11. PARTICIPANTS (If more than three individuals are signing, see Page 3.)

	in oo manaa	is and eighning, ede i age e./		V
A(1) PARTICIPANT'S NAME AND ADDRESS (Include Zip Code)	(2) SHARE	(3) SIGNATURE (By)	(4) TITLE/RELATIONSHIP OF THE INDIVIDUAL SIGNING IN THE REPRESENTATIVE CAPACITY	(5) DATE (MM-DD-YYYY)
B(1) PARTICIPANT'S NAME AND ADDRESS (Include Zip Code)	(2) SHARE	(3) SIGNATURE (By)	(4) TITLE/RELATIONSHIP OF THE INDIVIDUAL SIGNING IN THE REPRESENTATIVE CAPACITY	(5) DATE (MM-DD-YYYY)
C(1) PARTICIPANT'S NAME AND ADDRESS (Include Zip Code)	(2) SHARE	(3) SIGNATURE (By)	(4) TITLE/RELATIONSHIP OF THE INDIVIDUAL SIGNING IN THE REPRESENTATIVE CAPACITY	(5) DATE (MM-DD-YYYY)
12. CCC USE ONLY A. SIGNATUR	E OF CCC REF	PRESENTATIVE		B. DATE (MM-DD-YYYY)

NOTE: The following statement is made in accordance with the Privacy Act of 1974 (5 USC 552a - as amended). The authority for requesting the information identified on this form is the Commodity Credit Corporation Charter Act (15 U.S.C. 714 et seq), the Food Security Act of 1985 (16 U.S.C. 3801 et seq), the Agricultural Act of 2014 (16 U.S.C. 3831 et seq), the Agricultural Improvement Act of 2018 (Pub. L. 115-334) and 7 CFR Part 1410. The information will be used to determine eligibility to participate in and receive benefits under the Conservation Reserve Program. The information collected on this form may be disclosed to other Federal, State, Local government agencies, Tribal agencies, and nongovernmental entities that have been authorized access to the information by statute or regulation and/or as described in applicable Routine Uses identified in the System of Records Notice for USDA/FSA-2, Farm Records File (Automated). Providing the requested information is voluntary. However, failure to furnish the requested information will result in a determination of ineligibility to participate in and receive benefits under the Conservation Reserve Program.

Paperwork Reduction Act (PRA) Statement: The information collection is exempted from PRA as specified in 16 U.S.C. 3846(b)(1). The provisions of appropriate criminal and civil fraud, privacy, and other statutes may be applicable to the information provided. RETURN THIS COMPLETED FORM TO YOUR COUNTY FSA OFFICE.

In accordance with Federal civil rights law and U.S. Department of Agriculture (USDA) civil rights regulations and policies, the USDA, its Agencies, offices, and employees, and institutions participating in or administering USDA programs are prohibited from discriminating based on race, color, national origin, religion, sex, gender identity (including gender expression), sexual orientation, disability, age, marital status, family/parental status, income derived from a public assistance program, political beliefs, or reprisal or retaliation for prior civil rights activity, in any program or activity conducted or funded by USDA (not all bases apply to all programs). Remedies and complaint filing deadlines vary by program or incident.

Persons with disabilities who require alternative means of communication for program information (e.g., Braille, large print, audiotape, American Sign Language, etc.) should contact the responsible Agency or USDA's TARGET Center at (202) 720-2600 (voice and TTY) or contact USDA through the Federal Relay Service at (800) 877-8339. Additionally, program information may be made available in languages other than English.

To file a program discrimination complaint, complete the USDA Program Discrimination Complaint Form, AD-3027, found online at http://www.ascr.usda.qov/complaint-filing-cust.html and at any USDA office or write a letter addressed to USDA and provide in the letter all of the information requested in the form. To request a copy of the complaint form, call (866) 632-9992. Submit your completed form or letter to USDA by: (1) mail: U.S. Department of Agriculture Office of the Assistant Secretary for Civil Rights 1400 Independence Avenue, SW Washington, D.C. 20250-9410; (2) fax: (202) 690-7442; or (3) email: program.intake@usda.qov. USDA is an equal opportunity provider, employer, and lender.

CONTINUATION OF ITEM 10 – Identification of CRP Land

A. Tract No.	B. Field No.	C. Practice No.	D. Acres	E. Total Estimated C/S
527	13	CP1	3.21	\$ 241.00
527	15	CP1	13.86	\$ 1,040.00
527	16	CP1	141.54	\$ 10,616.00
527	17	CP1	6.48	\$ 486.00
527	18	CP1	4.28	\$ 321.00
527	19	CP1	9.78	\$ 734.00
527	21	CP1	2.80	\$ 210.00
527	22	CP1	4.59	\$ 344.00
527	24	CP1	62.24	\$ 4,668.00
527	25	CP1	2.40	\$ 180.00
527	27	CP1	1.69	\$ 127.00
527	28	CP1	9.78	\$ 734.00
527	30	CP1	46.27	\$ 3,470.00
527	31	CP1	8.65	\$ 649.00
527	32	CP1	19.15	\$ 1,436.00
527	33	CP1	39.44	\$ 2,958.00
527	36	CP1	50.42	\$ 3,782.00

Walla Walla, Washington

FSA - 578 (09-13-16)

Operator Name and Address

Farm Number: 4749

REPORT OF COMMODITIES FARM AND TRACT DETAIL LISTING

PROGRAM YEAR: 2022

DATE: 01/12/2022

PAGE: 1

Original: JMM Revision: NLA Cropland: 1,174.92 Farmland: 1,277.21

Tract Iumber	CLU/ Field	Crop/ Commodity	Var/ Type	Int Use	Act Use	Irr. Pr.	Org Stat	Nat. Sod	C/C Stat	Rpt Unit	Rpt Qty	Det Qty	Crop Land	Field ID	Official/ Measured	Planting Date	Planting Period	End Date
527	3	CRP	001			N	С	N	I	Α	13.10		Yes		N		01	2031
F	roducer				Share	50.00 50.00		Physical	Location		a, Washington a, Washington				NAP Ur	nit 4737	Signature Date	12/21/2021
	9	CRP	001			N	С	N	1	Α	50.84		Yes		N		01	2031
F	roducer				Share	50.00 50.00		Physical	Location		a, Washington a, Washington				NAP Ur	nit 4737	Signature Date	12/21/2021
	11	WHEAT	SWW	GR		N	С	Ν	- 1	Α	122.50		Yes		N	9/29/2021	01	
F	roducer				Share	10.00 10.00 80.00		Physical	Locatior	Walla Wall	a, Washington a, Washington a, Washington				NAP Ur	nit 4656	Signature Date	12/27/2021
	12	CRP	001			N	С	N	I	Α	5.56		Yes		N		01	2031
F	roducer				Share	50.00 50.00		Physical	Location		a, Washington a, Washington				NAP Ur	nit 4737	Signature Date	12/21/202 ²
	13	CRP	001			N	С	Ν	- 1	Α	3.21		Yes		N		01	2031
F	roducer				Share	50.00 50.00		Physical	Location		a, Washington a, Washington				NAP Ur	nit 4737	Signature Date	12/21/202
	14	FALOW				N	С	N	1	Α	66.26		Yes		N		01	
P	roducer				Share	10.00 10.00 80.00		Physical	Locatior	Walla Wall	a, Washington a, Washington a, Washington				NAP Ur	nit 4656	Signature Date	12/27/202 [,]
	15	CRP	001			N	С	Ν	1	Α	13.86		Yes		N		01	2031
F	roducer				Share	50.00 50.00		Physical	Location		a, Washington a, Washington				NAP Ur	nit 4737	Signature Date	12/21/202
	16	CRP	001			N	С	N	1	Α	141.54		Yes		N		01	2031
F	roducer				Share	50.00 50.00		Physical	Location		a, Washington a, Washington				NAP Ur	nit 4737	Signature Date	12/21/2021
	17	CRP	001			N	С	Ν	- 1	Α	6.48		Yes		N		01	2031
F	roducer				Share	50.00 50.00		Physical	Location		a, Washington a, Washington				NAP Ur	nit 4737	Signature Date	12/21/202
	18	CRP	001			N	С	N	1	Α	4.28		Yes		N		01	2031
F	roducer				Share	50.00 50.00		Physical	Location		a, Washington a, Washington				NAP Ur	nit 4737	Signature Date	12/21/202 ⁻
	19	CRP	001			N	С	Ν	1	Α	9.78		Yes		N		01	2031
F	roducer				Share	50.00 50.00		Physical	Location		a, Washington a, Washington				NAP Ur	nit 4737	Signature Date	12/21/2021

FSA - 578 (09-13-16)

FARM AND TRACT DETAIL LISTING

REPORT OF COMMODITIES

PROGRAM YEAR: 2022

DATE: 01/12/2022

PAGE: 2

Farm Number: 4749	FARM AND TRACT DETAIL LISTING	PAGE:

Tract Number	CLU/ Field	Crop/ Commodity	Var/ Type	Int Use	Act Use	Irr. Pr.	Org Stat	Nat. Sod	C/C Stat	Rpt Unit	Rpt Qty	Det Qty	Crop Land	Field ID	Official/ Measured	Planting Date	Planting Period	End Date
527	20	FALOW				N	С	N	- 1	Α	22.99		Yes		N		01	
P	roducer				Share	10.00 10.00 80.00		Physical I		Walla Wall	a, Washington a, Washington a, Washington				NAP Uni	t 4656	Signature Date 1	2/27/2021
	21	CRP	001			N	С	N	I	Α	2.80		Yes		N		01	2031
Р	roducer				Share	50.00 50.00		•			a, Washington a, Washington				NAP Uni	t 4737	Signature Date 1	2/21/2021
	22	CRP	001			N	С	N	1	Α	4.59		Yes		N		01	2031
Р	roducer				Share	50.00 50.00	FSA I	Physical I			a, Washington a, Washington				NAP Uni	t 4737	Signature Date 1	2/21/2021
	23	FALOW				N	С	N	I	Α	166.08		Yes		N		01	
P	Producer				Share	10.00 10.00 80.00	FSA I	Physical I		Walla Wall	a, Washington a, Washington a, Washington				NAP Uni	t 4656	Signature Date 1	2/27/2021
	24	CRP	001			N	С	Ν	1	Α	62.24		Yes		N		01	2031
P	roducer				Share	50.00 50.00	FSA I	Physical I			a, Washington a, Washington				NAP Uni	t 4737	Signature Date 1	2/21/2021
	25	CRP	001			N	С	N	1	Α	2.40		Yes		N		01	2031
P	roducer				Share	50.00 50.00	FSA I	Physical I			a, Washington a, Washington				NAP Uni	t 4737	Signature Date 1	2/21/2021
	26	FALOW				N	С	N	1	Α	68.98		Yes		N		01	
P	roducer				Share	10.00 10.00 80.00	FSA I	Physical I		Walla Wall	a, Washington a, Washington a, Washington				NAP Uni	t 4656	Signature Date 1	2/27/2021
	27	CRP	001			N	С	N	- 1	Α	1.69		Yes		N		01	2031
P	roducer				Share	50.00 50.00	FSA I	Physical I			a, Washington a, Washington				NAP Uni	t 4737	Signature Date 1	2/21/2021
	28	CRP	001			N	С	Ν	1	Α	9.78		Yes		N		01	2031
P	roducer				Share	50.00 50.00	FSA I	Physical I			a, Washington a, Washington				NAP Uni	t 4737	Signature Date 1	2/21/2021
	30	CRP	001			N	С	N	I	Α	46.27		Yes		N		01	2031
P	roducer				Share	50.00 50.00	FSA I	Physical I			a, Washington a, Washington				NAP Uni	t 4737	Signature Date 1	2/21/2021
	31	CRP	001			N	С	N	I	Α	8.65		Yes		N		01	2031
Р	roducer				Share	50.00 50.00	FSA I	Physical I			a, Washington a, Washington				NAP Uni	t 4737	Signature Date 1	2/21/2021
	32	CRP	001			N	С	N	1	Α	19.15		Yes		N		01	2031
P	roducer				Share	50.00 50.00	FSA I	Physical I			a, Washington a, Washington				NAP Uni	t 4737	Signature Date 1	2/21/2021

Walla Walla, Washington

FSA - 578 (09-13-16)

Farm Number: 4749

REPORT OF COMMODITIES FARM AND TRACT DETAIL LISTING

PROGRAM YEAR: 2022

DATE: 01/12/2022

PAGE: 3

Tract Number	CLU/ Field	Crop/ Commodity	Va Ty		nt Act se Use	Irr. Pr.	Org Stat	Nat. Sod	C/C Stat	Rpt Uni		Rpt Qty	Det Qty	Crop Land	Field ID	Official/ Measured	Plan Da	_	Planting Period	End Date
527	33	CRP	001			N	С	N	I	Α		39.44		Yes		N			01	2031
F	Producer				Share	50.00 50.00	FSA	Physical I	_ocatio			Washington Washington				NAP I	Unit 4737	(Signature Date	e 12/21/2021
	34	FALOW				N	С	N	1	Α		75.61		Yes		N			01	
F	Producer T				Share	10.00 10.00 80.00	FSA	Physical I	_ocatio	Walla	Walla,	Washington Washington Washington				NAP I	Unit 4656	(Signature Date	2 12/27/2021
	35	FALOW				N	С	N	1	Α	1	121.74		Yes		N			01	
F	Producer				Share	10.00 10.00 80.00	FSA	Physical l	_ocatio	Walla	Walla,	Washington Washington Washington				NAP I	Unit 4656	\$	Signature Date	2 12/27/2021
	36	CRP	001			N	С	N	1	Α		50.42		Yes		N			01	2031
F	Producer				Share	50.00 50.00	FSA	Physical I	₋ocatio		-	Washington Washington				NAP I	Unit 4737	5	Signature Date	2 12/21/2021
	37	FALOW				N	С	N	- 1	Α		34.68		Yes		N			01	
F	Producer				Share	10.00 10.00 80.00	FSA	Physical I	_ocatio	Walla	Walla,	Washington Washington Washington				NAP I	Unit 4656	(Signature Date	2 12/27/2021
Tract 527	Summary																			
PP Cr/Co		Type Int Use	<u>Irr Pr</u> N	Rpt Unit A	Rpt Qty 556.34		Cr/Co CRP	<u>Var/I</u>		<u>int Use</u>	<u>Irr Pr</u> N	Rpt Unit A	<u>Rpt (</u> 496.	- •	PP Cr/Co 01 WHEAT	<u>Var/Type</u> SWW	Int Use I	<u>Irr Pr</u> N	<u>Rpt Unit</u> A	Rpt Qty 122.50
Photo Nu		al Description: pland: 1,174.92			18,19-8-34,24-8- Reported on Cro	,					Differen	nce: 0.00			Reported o	n Non-Crop	land: 0.00			

Walla Walla, Washington

FSA - 578 (09-13-16)

Farm Number: 4749

Operator Name and Address

REPORT OF COMMODITIES **FARM SUMMARY**

PROGRAM YEAR: 2022

DATE: 01/12/2022

PAGE: 4

Original: JMM Revision: NLA Cropland: 1,174.92 Farmland: 1.277.21

NOTE: The following statement is made in accordance with the Privacy Act of 1974 (5 USC 552a - as amended). The authority for requesting the information identified on this form is 7 CFR Part 718, the Farm Security and Rural Investment Act of 2002 (Pub L. 107-171), and the Agricultural Act of 2014 (Pub, L. 113-79). The information will be used to collect producer certification of the report of acreage of crops/commodities and land use data which is needed in order to determine producer eligibility to participate in and receive benefits under FSA programs. The information collected on the form may be disclosed to other Federal, State, Local government agencies, Tribal agencies, and nongovernmental entities that have been authorized access to the information by statute or regulation and/or as described in applicable Routine Uses identified in the System of Records Notice for USDA/FSA-2, Farm Records File (Automated) and USDA/FSA-14, Applicant/Borrower. Providing the requested information is voluntary. However, failure to furnish the requested information may result in a denial of the producer's request to participate in and receive benefits under FSA programs. According to the Paperwork Reduction Act of 1995, an agency may not conduct or sponsor, and a person is not required to respond to, a collection of information unless it displays a valid OMB control number. The valid OMB control number for this information collection is 0560-0175. The time required to complete this information collection is estimated to average 30 minutes per response, including the time for reviewing instructions, searching existing data sources, gathering and maintaining the data needed, and completing and reviewing the collection of information. The provisions of criminal and civil fraud, privacy, and other statutes may be applicable to the information provided, RETURN THIS COMPLETED FORM TO YOUR COUNTY FSA OFFICE.

			C	Crop/ ommodity	Variety/ Type	Share	Crop/ Commodity	Variety/ Type	Share	Crop/ Commod		ariety/ S Гуре	Share	Crop/ Commodity	Variety/ Type	Share
			CRP		001	50.00	FALOW		10.00	WHEA ⁻	Т :	SWW	10.00			
				CRP	001	50.00	FALOW		10.00	WHEAT		SWW	10.00			
				FALOW		80.00	WHEAT	SWW	80.00							
Planting	Crop/	Variety/	Intended	Irrigation	Reporting	Reported	Determined		Planting	Crop/	Variety		8		Reported	Determined
Period	Commodity	Type	Use	Practice	Unit	Quantity	Quantity		Period	Commodity	Type	Use	Practice	Unit	Quantity	Quantity
01	CRP	001		N	Α	496.08			01	FALOW			N	Α	556.34	
01	WHEAT	SWW	GR	N	Α	122.50										

CERTIFICATION: I certify to the best of my knowledge and belief that the acreage of crops/commodities and land uses listed herein are true and correct and that all required crops/commodities and land uses have been reported for the farm as applicable. Absent any different or contrary prior subsequent certification filed by any producer for any crop for which NAP coverage has been purchased, I certify that the applicable crop, type, practice, and intended use is not planted if it is not included on the Report of Commodities for this crop year. The signing of this form gives FSA representatives authorization to enter and inspect crops/commodities and land uses on the above identified land. A signature date (the date the producer signs the FSA-578) will also be captured.

Operator's Signature (By) Title/Relationship of Individual Signing in the Representative Capacity

Date

In accordance with Federal civil rights law and U.S. Department of Agriculture (USDA) civil rights regulations and policies, the USDA, its Agencies, offices, and employees, and institutions participating in or administering USDA programs are prohibited from discriminating based on race, color, national origin, religion, sex, gender identity (including gender expression), sexual orientation, disability, age, marital status, family/parental status, income derived from a public assistance program, political beliefs, or reprisal or retaliation for prior civil rights activity, in any program or activity conducted or funded by USDA (not all bases apply to all programs). Remedies and complaint filing deadlines vary by program or incident. Persons with disabilities who require alternative means of communication for program information (e.g., Braille, large print, audiotable, American Sign Language, etc.) should contact the respons ble Agency or USDA's TARGET Center at (202) 720-2600 (voice and TTY) or contact USDA through the Federal Relay Service at (800) 877-8339. Additionally, program information may be made available in languages other than English. To file a program discrimination complaint, complete the USDA Program Discrimination Complaint Form, AD-3027, found online at http://www.ascr. usda.gov/complaint filing cust.html and at any USDA office or write a letter addressed to USDA and provide in the letter all of the information requested in the form. To request a copy of the complaint form, call (866) 632-9992. Submit your completed form or letter to USDA by: (1) mail: U.S. Department of Agriculture Office of the Assistant Secretary for Civil Rights 1400 Independence Avenue, SW Washington, D.C. 20250-9410: (2) fax: (202) 690-7442; or (3) email: program.intake@usda.gov. USDA is an equal opportunity provider, employer, and lender.